Book 10, Page 34 Inst. # 304779 PLAT SHOWING -589°22'26"E_ 2657.23'--- · ---CRANE SHORES SUBDIVISION S.07 S.08 S.08 1/4 S89"22'26"E 664.20", SEE DETAIL "A" ROSEBERRY ROAD A PORTION OF THE NORTHWEST 1/4 OF "NO CAP" SECTION 17, TOWNSHIP 16 NORTH, RANGE 3 EAST, 5.18 564.30 1328.73 S,17 TRUE POINT OF BEGINNING BLOCK BOISE MERIDIAN, VALLEY COUNTY, IDAHO 60 2.4 W 1/16 CP&F 61 2005 CP&F 59 INST# 277951 FOX LAND SURVEYS, INC. 23 INST 77 58 SCALE: 1"=200 38 22 CP&F 57 ᇳ INST# BLDCK PL55357 21 8LOCK 1 ج 54 55 NOTES CURVE TABLE
 CURVE
 RADIUS
 DELTA
 LENGTH
 TANGENT
 CHORD BEARING
 CHORD DISTANCE

 C1
 30.00
 B9°59'26"
 47.12
 30.00
 \$45°30'34"W
 42.42
 THIS SUBDIVISION IS SUBJECT TO COMPLIANCE WITH IDAHO CODE SECTION 31-3805 CONCERNING IRRIGATION USE.
 ANY RESUBDIVISION OF THIS PLAT SHALL COMPLY WITH THE APPLICABLE ZONING REGULATIONS IN EFFECT AT THE TIME FOR EACH PROPERTY. 20 "NO CA 19 52 LEGEND 97 OF RESUBDIVISION. PROPERTY BOUNDARY LINE 3. BUILDING SETBACKS SHALL CONFORM WITH APPLICABLE ιŔ BUILDING SETBACKS SHALL CONFORM WITH APPLICABLE SECTIONS OF THE ZONING TITLE.

4. ALL RESIDENTIAL LOTS WITHIN THIS SUBDIVISION WILL BE PROVIDED WITH LOCKESTIC WATER SERVICE BY THE NORTH LAKE RECREATIONAL SEWER AND WATER DISTRICT. THE PROPOSED WATER SERVICES SHALL BE CONNECTED IP PROPOSED WATER SERVICES SHALL BE CONNECTED IP PROPOSED WATER MAINS TO PROVIDE SERVICE TO THE SUBDIVISION. WILL BE PROVIDED WITH SANITARY SEWER SERVICE BY THE NORTH LAKE RECREATIONAL SEWER AND WATER DISTRICT. THE PROPOSED SEWER SEWER SERVICES SHALL BE CONNECTED TO PROPOSED SEWER MAINS TO PROVIDE SERVICE TO THE SUBDIVISION.

6. LOTS 1, & 25, BLOCK 1; LOT 4, 9, 20 & 25, BLOCK 2 ARE COMMON LOTS AND SHALL BE OWNED AND MAINTAINED BY THE CRANE SHORES HOMEOWNERS ASSOCIATION.

7. PRIVATE ROADS WILL NOT BE MAINTAINED BY THE COUNTY NOW OR IN THE FUTURE. 51 18 SECTION LINE 1/4 SECTION LINE LINE 17 LOT LINE RIGHT-OF-WAY LINE __ · __ · _ TIE/DETAIL LINE 16 46 47 FOUND ALUMINUM CAP MONUMENT DETAIL A FOUND BRASS CAP MONUMENT FOUND 5/8" REBAR, CAP TYPE NOTED (SET PLASTIC CAP STAMPED "FLSI PLS 7612" ON ALL MARKED AS "NO CAP") SET 5/8" REBAR WITH PLASTIC CAP STAMPED "FLSI PLS 7612" NTS 1 8 15 45 ZONE X BLOCK 2 14 SEE ZONE A 42 BASIS OF BEARINGS 41 BLOCK 39 THE BASIS OF BEARINGS IS BETWEEN THE FOUND 5/8" REBAR WITH NO CAP. NOW OR IN THE FUTURE.

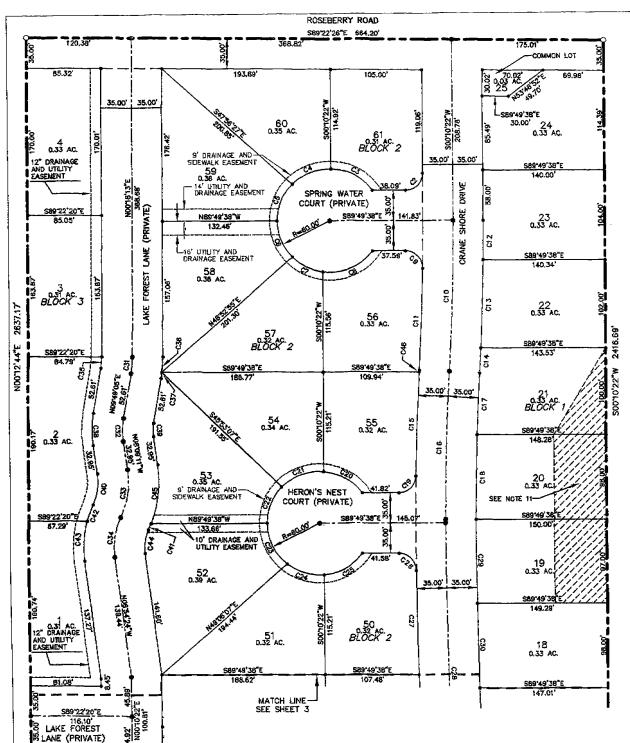
8. LOT 25, BLOCK 2 IS A PRIVATE PARK AND SHALL BE OWNED AND MAINTAINED BY THE CRANE SHORES HOMEOWNERS SET PLASTIC CAP STAMPED "FLSI PLS 7612", MARKING THE NORTH CORNER OF SECTION 17, TOWNSHIP 18 NORTH, RANGE 3 EAST, BOISE MERIDIAN, AND THE FOUND ALUMINUM CAP MONUMENT MARKING THE SOUTH 13 263 38 ASSOCIATION.

9. ALL LOT LINES COMMON TO PUBLIC RICHT-OF-WAY OF CRAIRE SHORES SUBDIVISION HAVE A 10 FOOT WIDE PUBLIC YOUTLINES, DRAINAGE AND IRRIGATION EASEMENT. HOWEVER, THIS Z SHALL NOT PRECLUDE THE CONSTRUCTION OF PROPER HARD SURFACED DRIVEWAYS FOR ACCESS TO EACH INDIVIDUAL LOT.

10. UTILITES HAVE NOT BEEN INSTALLED AT TIME OF % CORNER OF SECTION 17, WHICH BEARS SOUTH 00'06'51" WEST, A DISTANCE OF 5,270.47 FEET 12 36 MATCH TIME 11 CERTIFICATE NOTE CERTIFICATION AND CERTIFY AS USED HEREIN MEAN TO STATE OR DECLARE A PROFESSIONAL OPINION OF CONDITIONS REGARDING THOSE FACTS OR FINDINGS, WHICH ARE THE SUBJECT OF THE GERTIFICATION, AND DOES NOT CONSTITUTE A WARRANTY OR GUARANTEE, EITHER EXPRESS OR IMPLIED. TO UTILITIES HAVE NOT BEEN INSTALLED AT TIME.

11. GEO-ENGINEERS, INC. HAS DETERMINED THAT WETLANDS EXIST WITHIN A PORTION OF LOTS 19, 20, AND 21, BLOCK 1. NO CONSTRUCTION SHALL OCCUR WITHIN THE HATCHED AREA SHOWN 10 30 HEALTH CERTIFICATE N89'34'14"W 9 ON SAID LOTS EXCEPT AS PERMITTED BY THE APPROPRIATE 29 SANITARY RESTRICTIONS AS REQUIRED BY IDAHO CODE, TITLE 50, CHAPTER 13 ARE IN FORCE ON LOTS 1 THROUGH 25, BLOCK 1; LOTS 1 THROUGH 61, BLOCK 2; AND LOTS 1 THROUGH 4, BLOCK 3. NO OWNER SHALL CONSTRUCT ANY BUILDING, DWELLING, OR SHELTER WHICH NECESSITATES THE SUPPLYING OF WATER OR SEWAGE FACILITIES FOR PERSONS USING SUCH PREMISES UNTIL SANITARY RESTRICTION REQUIREMENTS ARE SATISFIED. PEDERAL, STATE, AND/OR LOCAL ENTITIES.

12. THE ARMY CORPS OF ENGINEERS IS ASSERTING 28 27 26 E LE THE ARMI LOURS OF THE STREAM AND/OR GULLY AREAS WITHIN A PORTION OF LOTS 39, 40, 45, 46, 47, 48, 51, 52, 53, 54, 57, 58, 59, AND 60, BLOCK 2. CONSULT WITH THE ARMY CORPS OF ENGINEERS PRIOR TO CONDUCTING ANY EARTHWORK WITHIN THE BLOCK 灶 22 25 7 W STREAM AND/OR GULLY AREAS. 0 21 6 30 4 7 80 central district health department Ĺ JHPLATED 17 DETAIL B 20 19 18 NTS Ø MATCH LINE 13 15 14 CCR15 # 304783 BLOCK 1 12 S89"29"43"E 2 293.28 SEE DETAIL "B" ⊣NST# 277950 INST# 281525 BLOCK 2 -N89'34'14"W 2.27 1/4 3 10 6 5 "NO CAP" "PLS5357" \$89"25"19"E 866.01* 881.98 2662.94 589"25"19"F "PLS5357" N89'25'19"W 925.73' "NO CAR ZONE X ZONE A CW 1/16 CP&F 7612 INST# 277952 SERVICES SY INST# 281524 FOX LAND SURVEYS, INC. Instrument # 304779 4696 OVERLAND ROAD SUITE 162 BOISE ID 83705 VALLEY COUNTY, CASCADE, IDAHO 208-342-7957 - FAX 208-342-7437 2006-01-11 02:10:00 No. of Pages: 0 SHEET 1 OF 7 INDEX# 1631~17-4-0-0-00-00 ACAD DWG. FILE 414-FP Recorded for : MICHELLE BASYE LELAND G. HEINRICH Ex-Officio Recorder Deputy Index to: PLAT



PLAT SHOUDIO

CRANE SHORES SUBDIVISION

A PORTION OF THE NORTHWEST 1/4 OF SECTION 17, TOWNSHIP 16 NORTH, RANGE 3 EAST, BOISE MERIDIAN, VALLEY COUNTY, IDAHO

> 2005 FOX LAND SURVEYS, INC.

SČALE: 1"-50



				URVE TABLE		
CURVE	RADIUS	DELTA	LENGTH	TANGENT	CHORD BEARING	CHORD DISTANCE
C1	30.00	90'14'27"	47.25	30.13	S45 22'56"W	42.52
C2	20.00	\$0.00,00,	31.42	20.00	N4510'22"E	28.28
_ C3	60.00	52'34'17	55.Q5	29.64	N61"47"54"W	53.14
C4	60.00	46 53 06	49.10	26.02	S68'28'24"W	47.74
Ċ5	60.00	44'51'29"	46.98	24.77	522'36'06"W	45.78
C6	60.00	44'38'47"	46.75	24.64	S22'09'02"E	45.58
Ć7	60.00	37'31'23"	39.29	20.38	S63"14"06"E	38.60
CB	60.00	62'08'43"	65.QB	36.16	N86'55'50'E	61.83
C9	20.00	91'02'49"	31.78	20.37	N4418'14"W	28.54
C10	3065.00	346'23"	175,10	87,57	N01'48'33"E	175.07
C11	3030.00	213'34"	117,73	5B.87	N02"19'58"E	117.72
C12	3100.00	0.51,00	45.99	23.60	N00'35'52"E	45.99
C13	3100.00	1'53'11"	102.06	51.03	N01*57'58"E	102.05
C14	3100.00	0'32'12"	29.04	14,52	N03'10'39"E	29.04
C15	3100.00	2"13"34"	120.44	6G.23	S0217'45"W	120.44
C16	3055.00	311'51"	171.05	85.55	S01'50'49"W	171.03
C17	3030.00	1'20'38"	71.07	35.34	S02'46'26"W	71.07
C18	3030.00	15113	98.03	49.01	S0170'30'W	98.01
C19	20.00	88'59'24"	31.06	19.65	N45'40'41"E	28.03
C20	60,00	49'28'14"	51,81	27.64	N6014'53°W	50.21
C21	60.00	5018'56"	52.69	28.18	S69'51'32"W	51.01
C22	60.00	44'31'42"	46.63	24.58	\$22*26*13*W	45.47
C23	60.00	51'57'51"	54.42	29.24	\$25'48'34"E	52.57
C24	60.00	42'52'48"	44.90	23.55	\$73"3"53"E	43.86
C25	60.00	49'28'14"	51.81	27.64	N60'35'36"E	50.21
C26	20.00	89'29'25"	31.24	19.62	N45*04*55*W	28.16
C27	6185.CD	1'07'01"	120,18	60.10	500'53'43"E	120.18
C28	6130.00	348'40"	354.24	177.17	S01*26*42*E	354.19
C29	6095.00	0 54 43	97.01	48.50	S00"4'44"E	97.00
C30	6095.00	0'55'17"	98.02	49,01	S01'09'44"E	96.02
G31	115.00	9'30'52"	19.10	9.57	S05'03'39"W	19.07
C32	85.00	17'58'16"	26.66	13.44	S00'49'57"W	26.55
333	99.00	33'03'21"	57.12	29,38	N08'22'30"E	56.33
634	85.00	31'48'34"	47.10	24.22	S08'59'53"W	46.59
035	80.00	9'30'52"	13.28	6.66	N05'03'39"E	13.27
36	150.00	6'52'14°	17.98	9.00	N03'44'20"E	17.98
637	150.00	2'38'38"	6.92	3.46	N08'29'48"E	6.92
C38	120.00	17'56'15"	37.64	18.97	N00'49'57"E	37.48
C39	50.00	175816"	15.68	7.91	S00'49'57"W	15.62
C40	64.00	33'03'21"	36.92	18.99	N08'22'30"E	36,41
C41	134,00	3'26'13"	8.04	4.02	N2311'04"E	8.04
C42	120.00	9'33'59"	20.04	10.04	S20'07'11"W	20.01
CAS	120.00	2214.35	46.58	23.59	S0412'53"W	46.29
C44	50.00	31'48'34"	27.76	14.25	S08'59'53"W	27,40
C45	134,00			35.43	N06'39'23"E	68.50
C46		29'37'08"		1.00		2.00
U+0	3100,00	00/02/13	1 200	1,100	N03'25'38"E	

LEGEND

PROPERTY BOUNDARY LINE

LOT LINE CENTER LINE

- SET 1/2" REBAR WITH PLASTIC CAP STAMPED "FLSI PLS 7612"

 SET 5/8" REBAR WITH PLASTIC CAP STAMPED "FLSI PLS 7612"

 O FOUND 5/8" REBAR, CAP TYPE NOTED (SET PLASTIC CAP STAMPED "FLSI PLS 7612"

 OF STAMPED "FLSI PLS 7612" ON ALL MARKED AS "NO CAP")



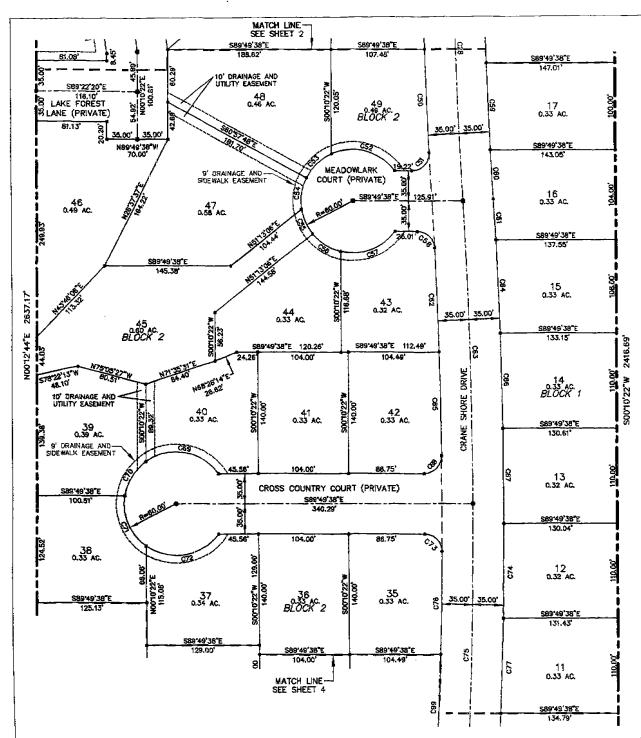
POX LAND BURM

4695 OVERLAND ROAD SUITE 162 BOISE ID 83705 208-342-7957 - FAX 208-342-7437

INDEX# 1631-17-4-0-0-00-00

ACAD DWG. FILE 414-FP

SHEET 2 OF 7



PLAT CHOKING

CRANE SHORES SUBDIVISION

A PORTION OF THE NORTHWEST 1/4 OF SECTION 17, TOWNSHIP 16 NORTH, RANGE 3 EAST, BOISE MERIDIAN, VALLEY COUNTY, IDAHO 2005

FOX LAND SURVEYS, INC.

SCALE: 1"=50"



			C	URVE TABLE		
CURVE	RADIUS	DELTA	LENGTH	TANGENT	CHORD BEARING	CHORD DISTANCE
C50	6165,00	1'06'26"	119.14	59.57	S02'00'27'E	119.13
C51	20,00	92'44'02"	32.37	20,9B	N43'48'21"É	28.95
C52	60.00	77'59'05"	81.67	48,57	N74'30'19"W	75.51
C53	60.00	39"35"04"	41.45	21,59	S46'42'37"W	40.63
C54	60,00	35'41'59"	37.38	19,32	S09'04'05"W	36.78
C55	60,00	30'00'00"	31.42	16.08	\$2346'54'E	31,08
Ç56	60.00	37'27'56"	39.23	20.35	\$57'30'52"E	38.54
C57	60.00	67'53'41"	71.10	40.39	N89'48'20"E	67.01
C58	20.00	8712'47"	30.44	19.05	N461315W	27,59
C59	6095.00	0'56'27"	100.08	50.04	S02'05'37'E	100.08
C80	6095.00	0'32'12"	57.09	28,54	S02'49'56'E	57.08
C61	8165.00	0'26'15"	47.07	23.53	N02'52'54"W	47.07
C62	6095.00	10817	121.06	60.53	NO2'02'30"W	121,06
C63	6130,00	6'29'58"	695.38	348.08	S00'08'57"W	595.00
C54	6165.00	170016	108.08	54.05	N02'09'39"W	108.08
C65	6095,00	1'07'35"	119.82	59.92	N00'54'34"W	119.62
C66	6165.00	1'01'22"	110.05	55.02	N01'08'50"W	110.03
C67	6165,00	1'01'20"	109.99	55.00	N00'07'29"W	109.99
C88	20.00	90'30'55"	31.60	20.18	N44'54'64"E	25.41
C69	60,00	89'39'24"	93.89	59.64	NB0'20'28"W	84.60
C70	60.00	45'31'36"	47.68	25,18	\$32'04'02"W	46.43
C71	60.00	63'47'20"	56.80	37.34	S22'35'26"E	63.40
C72	60,00	89'39'25"	93.89	59,84	N80'41'11"E	84.60
C73	20.00	90'30'54"	31.60	20,18	N44'34'11"W	28,41
C74	6165.00	1'01'21"	110.02	55.01	NO0"53"51"E	110,01
C75	6130.00	6"29"58"	695,38	348.08	N00'08'57"E	695.00
C76	6095.00	1'07'36"	119,85	59.92	N014517E	119.B4
C77	6165.00	1'01'22"	110.05	55.03	NO1°55'13"E	110.05

LEGEND

PROPERTY BOUNDARY LINE

- LOT LINE -- CENTER LINE -- RIGHT-OF-WAY LINE

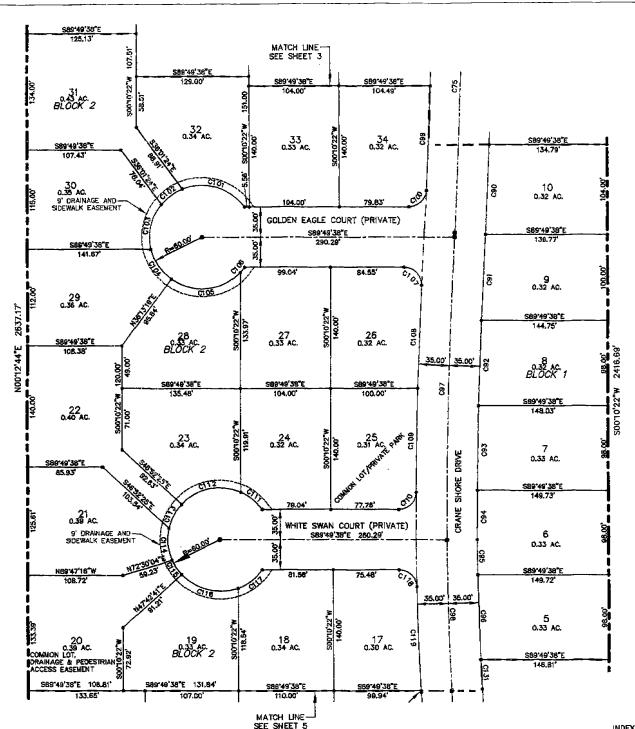
----- EASEMENT LINE

SET 1/2" REBAR WITH PLASTIC CAP STAMPED "FLSI PLS 7612"
SET 5/6" REBAR WITH PLASTIC CAP STAMPED "FLSI PLS 7612"
O FOUND 5/8" REBAR, CAP TYPE NOTED (SET PLASTIC CAP STAMPED "FLSI PLS 7612" ON ALL MARKED AS "NO CAP")



FOX LAND SURN

4696 OVERLAND ROAD SUITE 162 BOISE ID 83705 208-342-7957 - FAX 208-342-7437



PLAT SHOURS

CRANE SHORES SUBDIVISION

A PORTION OF THE NORTHWEST 1/4 OF SECTION 17, TOWNSHIP 16 NORTH, RANGE 3 EAST, BOISE MERIDIAN, VALLEY COUNTY, IDAHO

> 2005 FOX LAND SURVEYS, INC.

SCALE: 1"-50"



			<u>c</u>	URVE TABLE		
CURVE	RADIUS	DELTA	LENGTH	TANGENT	CHORD BEARING	CHORD DISTANCE
C9O	6165.CD	0'58'03"	104.10	52.05	N02'54'56"E	104.10
C91	6095.00	0'56'28"	100.11	50.06	S03'01'20"W	100,11
C92	6095.00	0'55'18"	98.04	49.03	S02'05'27"W	96.04
C93	6095.00	0'55'17"	99.02	49.01	S01"10'09"W	98,01
C94	6095.00	0'32'09"	57.00	28.50	S00*26'26"W	57.00
C95	3030.00	0'46'31"	41,00	20.50	S00"12"54"E	41.00
C96	3030.00	1'51"15"	98.05	49.03	S01'31'47"E	98.04
C97	6130.00	31912"	355.20	177.65	S01'49'58"W	355.15
C98	3065.00	316'23"	175.10	87,57	501'27'50'E	175,07
C99	6095.00	10817	121.06	60,53	N02*23*13*E	121.08
C100	20.00	8712'48"	30,44	19.05	N48"33"58"E	27.59
C101	60.00	76'01'59"	79.52	46.91	N73'31'45"W	73.91
C102	60.00	28'57'18"	30.32	15.49	\$53*58'36"W	30.00
C103	60.00	52'49'12"	55.31	29,80	S13'05'21"W	53.37
C104	60.00	40'27'29"	42,37	22.17	533'32'59"E	41.49
C105	60.00	82'54'08"	86.82	52.99	N84'46'12'E	79.44
C108	60.00	7"27"39"	7,61	3,91	N30/3518 E	7.81
C107	20.00	92'44'01"	32.37	20.98	N43'27'37"W	28.95
C108	6165.00	1'06'26"	119.13	59.57	S02'21'10"W	119.13
C109	6165.00	1'07'01"	120.18	60.10	S0144'27"W	120,18
C110	20.00	89'29'26"	31,24	19.82	N45°25'39°E	28.16
C111	60.00	30'58'08"	32.43	16.62	N50'59'50"W	32.04
C112	60.00	70'23'31"	73.71	42.32	\$78"19"21"W	69.17
C113	60.00	30'00'00"	31,42	16.03	S28 07 35 W	31.08
C114	60.60	3613'37"	37,94	19.63	\$045914°E	37.31
C115	60.00	1971117"	20,09	10.14	\$32'41'41 E	20.00
C118	60.00	5718'23°	70.48	39.94	575'56'31"E	66,50
C117	60.00	34'32'49"	36.18	18.66	N53'07'53"E	35.63
C118	20.00	86'59'24"	31.06	19.65	N45"19"56"W	26.03
C119	3100.66	273'34"	120.44	60.23	S01°57'02"E	120.44

LEGEND

PROPERTY BOUNDARY LINE

- LOT LINE CENTER LINE

-- - RIGHT-OF-WAY LINE

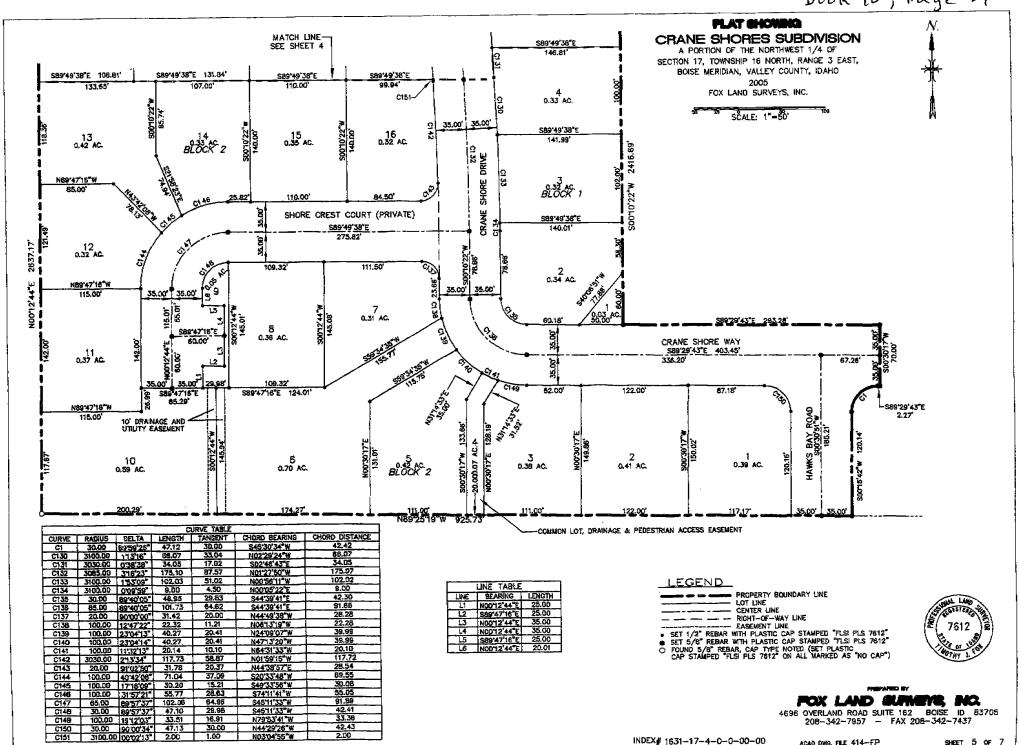
---- EASEMENT LINE

SET 1/2" REBAR WITH PLASTIC CAP STAMPED "FLSI PLS 7612"
SET 5/6" REBAR WITH PLASTIC CAP STAMPED "FLSI PLS 7612"
FOUND 5/6" REBAR, CAP TYPE NOTED (SET PLASTIC CAP STAMPED "FLSI PLS 7612"
CAP STAMPED "FLSI PLS 7612" ON ALL MARKED AS "NO CAP")



fox land surveys, no.

4696 OVERLAND ROAD SUITE 162 BOISE ID 83705 208-342-7957 - FAX 208-342-7437



ACAD DWG. FILE 414-FP

SHEET 5 OF 7